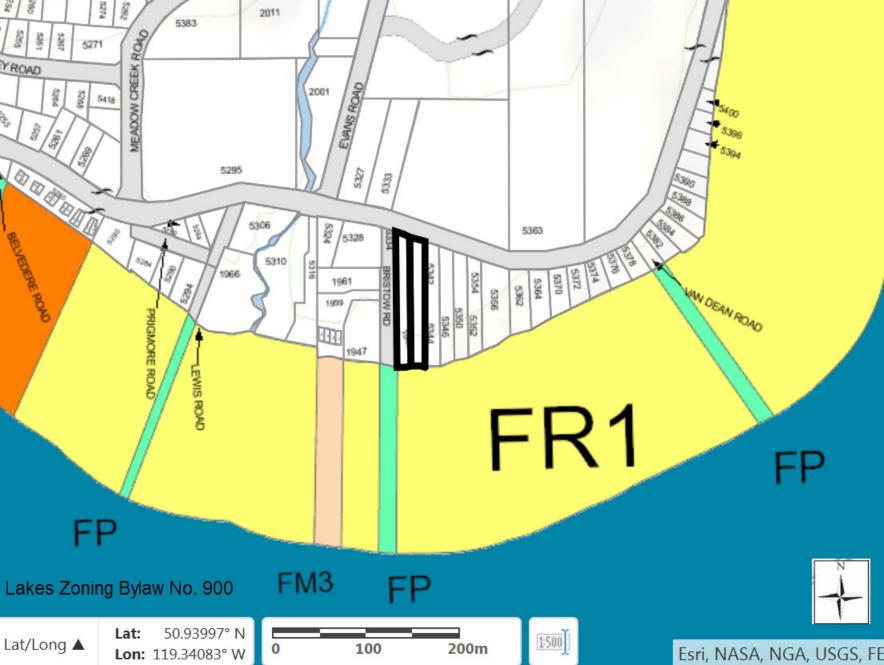




Esri, NASA, NGA, USGS, FI







## NOTES

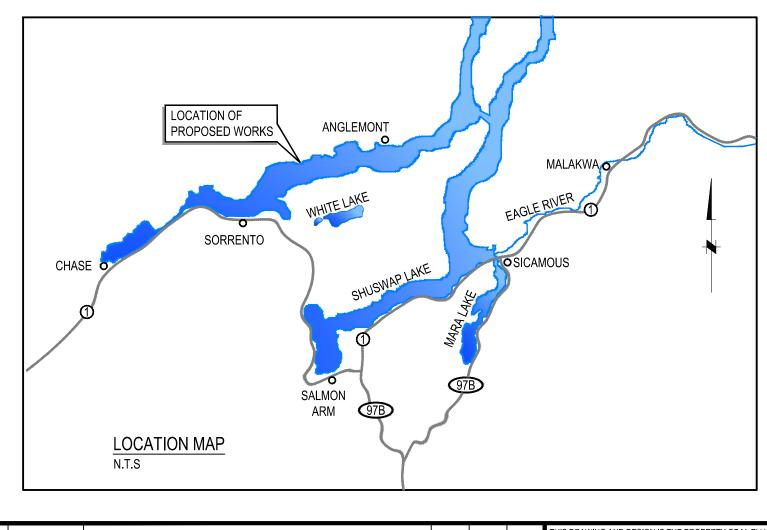
SIGNAGE TO BE SPECIFIED DURING DETAILED DESIGN STAGE

2. ADJACENT FORESHORE ZONED FR1. SETBACKS FOR FR1 ZONE INCLUDE:

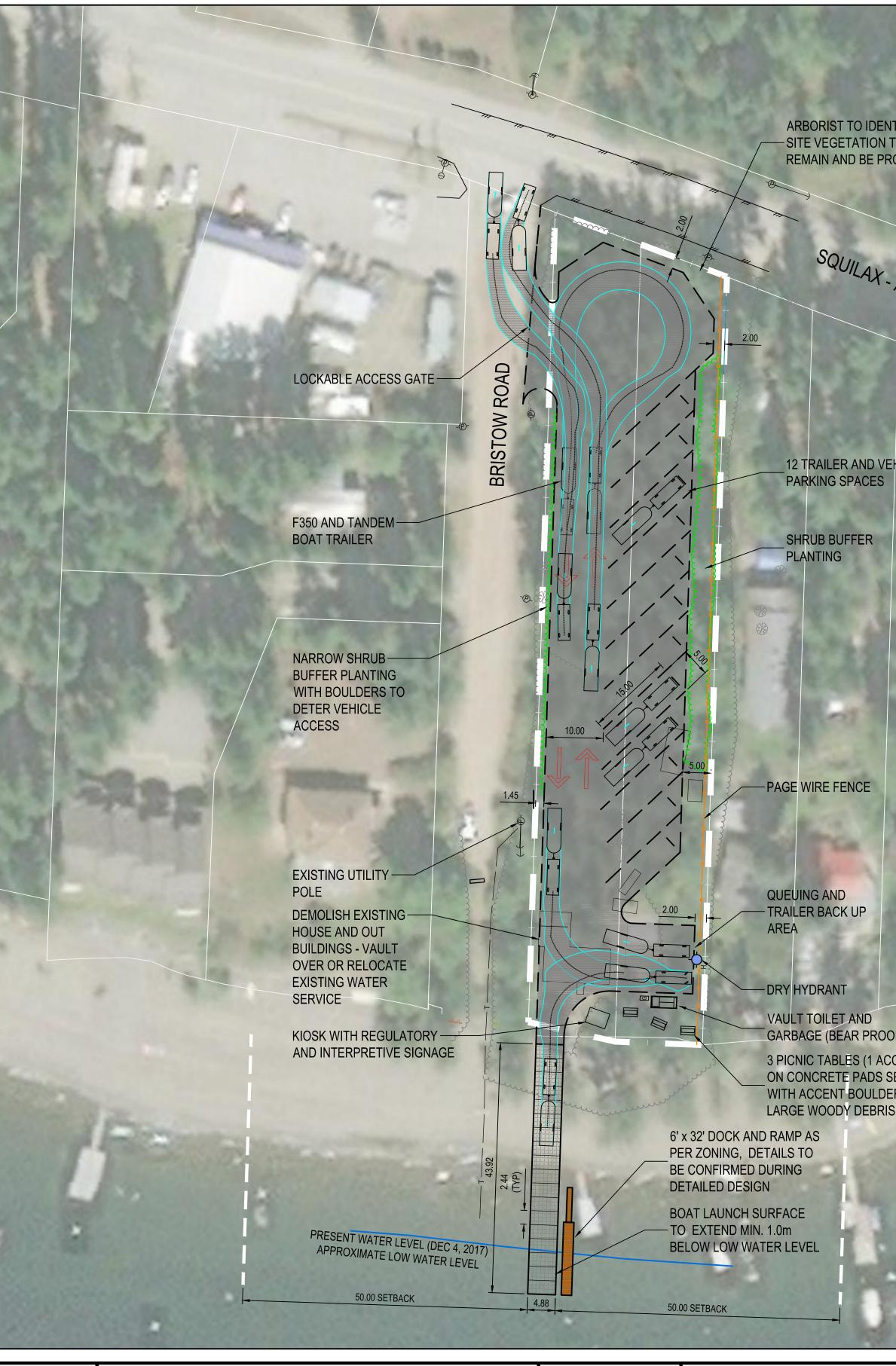
- FLOATING DOCK, PRIVATE MOORING BUOY OR BOAT LIFT: 6m FROM FORESHORE PARK (FP).
- PRIVATE MOORING BUOY: 50m FROM ANY BOAT LAUNCH OR MARINA.

LEGEND






Rev	Date	Description	Drawn	Design	App'd		ORIGINAL DWG	SIZE: ANSI D (22" x 34")
PA	2018-01-11	FOR INFORMATION	DL	DL	EB	HAND DIGGING OR HYDROVAC AND ADVISE THE ENGINEER OF POTENTIAL CONFLICTS.		
PB	2018-01-18	ADDITIONAL PARKING AND SETBACKS ADDED, DOCK ADJUSTED	DL	DL		UNDERGROUND CONDUITS, PIPES, CABLES OR OTHER FACILITIES WHETHER SHOWN OR OMITTED FROM THIS PLAN. PRIOR TO CONSTRUCTION CONTRACTOR SHALL EXPOSE LOCATIONS OF ALL EXISTING FACILITIES BY		
PC	2018-01-22	SIGNAGE KIOSK ADDED	DL	DL		INFORMATION ON EXISTING UNDERGROUND FACILITIES MAY NOT BE COMPLETE OR ACCURATE. MœLHANNEY, ITS EMPLOYEES AND DIRECTORS ARE NOT RESPONSIBLE NOR LIABLE FOR THE LOCATION OF ANY		
2						BY ANY THIRD PARTY, INCLUDING CONTRACTORS, SUPPLIERS, CONSULTANTS AND STAKEHOLDERS, OR THEIR EMPLOYEES OR AGENTS, WITHOUT MCELHANNEY'S PRIOR WRITTEN CONSENT.		
i						EMPLOYEES, SUBCONSULTANTS AND AGENTS WILL NOT BE LIABLE FOR ANY LOSSES OR OTHER CONSEQUENCES RESULTING FROM THE USE OR RELIANCE UPON, OR ANY CHANGES MADE TO, THIS DRAWING,	0	1:500
						REQUIREMENTS OF THE APPLICABLE PUBLIC AGENCIES AT THE TIME OF PREPARATION. Mcelhanney, ITS		
						WILL NOT BE HELD RESPONSIBLE FOR THE IMPROPER OR UNAUTHORIZED USE OF THIS DRAWING AND DESIGN. THIS DRAWING AND DESIGN HAS BEEN PREPARED FOR THE CLIENT IDENTIFIED. TO MEET THE STANDARDS AND		
<u>n</u>						THIS DRAWING AND DESIGN IS THE PROPERTY OF McELHANNEY CONSULTING SERVICES LTD. (McELHANNEY) AND SHALL NOT BE USED, REUSED OR REPRODUCED WITHOUT THE CONSENT OF McELHANNEY. McELHANNEY		





McElhanney Consulting Services Ltd.

710 Laval Crescent Kamloops BC Canada V2C 5P3 Tel 250 374 2200



Approved Sealed

ENTIFY ON N TO PROTECTE			a have with a
- ANGL	EMONT ROAD		
/EHICLE			The second s
All and and			and the second sec
DOF) ACCESSIBL SET IN SA DERS AND RIS	ND	0	C Martin Contraction
	SHUSWAP	AKE	A REAL PROPERTY AND A REAL
ст	CSRD 555 HARBOURFRONT DR NE SALMON ARM, BC BRISTOW BOAT LAUNCH & PARK BOAT LAUNCH & PARK PRELIMINARY LAYOUT BRISTOW ROAD CELISTA, BC	Drawing No. 07 Project Number 2431-329-05	Rev.













