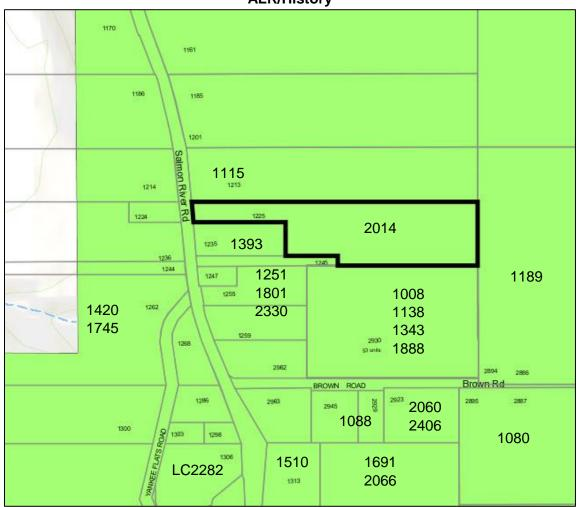
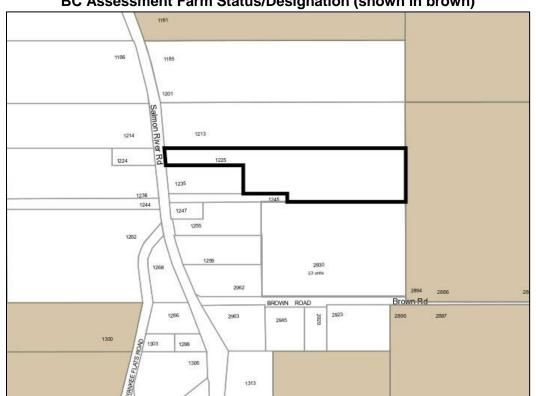


ALR/History



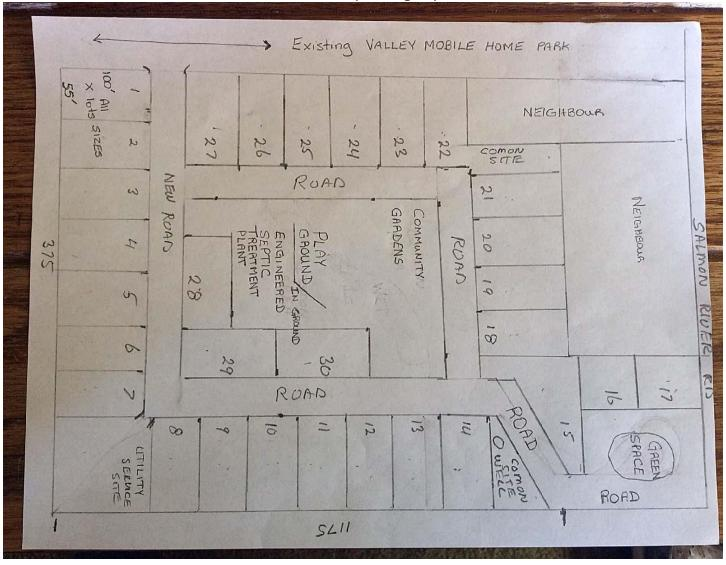




OCP/Zoning RH Salmon River Rd R MHP St units Brown Rd BROWN ROAD

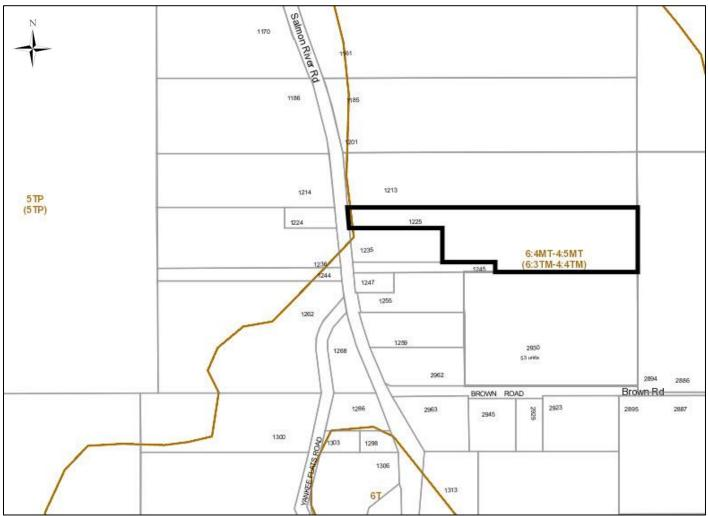


Site Plan (from agent)





Soils



Orthophotograph





Photos 10 12 2017


Facing south at the road from the driveway at 1225 Salmon River Road



Facing north at the road from the driveway at 1225 Salmon River Road



Facing east at the driveway at 1225 Salmon River Road



Facing west at the driveway on the right and the accessory buildings



Facing east at the back and side property lines



Facing southeast at the accessory buildings



Facing northwest where the single family dwelling was located



Facing southeast at the marshy area in the centre of the property



Facing south at the Valley Mobile Home Park



Facing west at the driveway on the right and the accessory buildings



Facing northeast at the back of the property



Facing west at the back of the property



Facing southwest at the back of the property and Valley Mobile Home Park



Facing northeast from Brown Road at Salmon River Road



Facing north at one of the entrances to Valley Mobile Home Park



Facing north at the proposed entrance to the expansion to the mobile home park onto the subject property