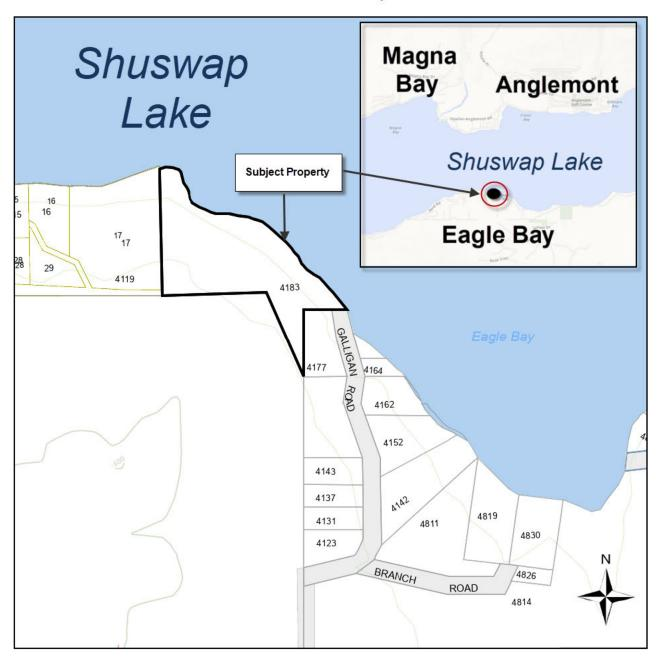
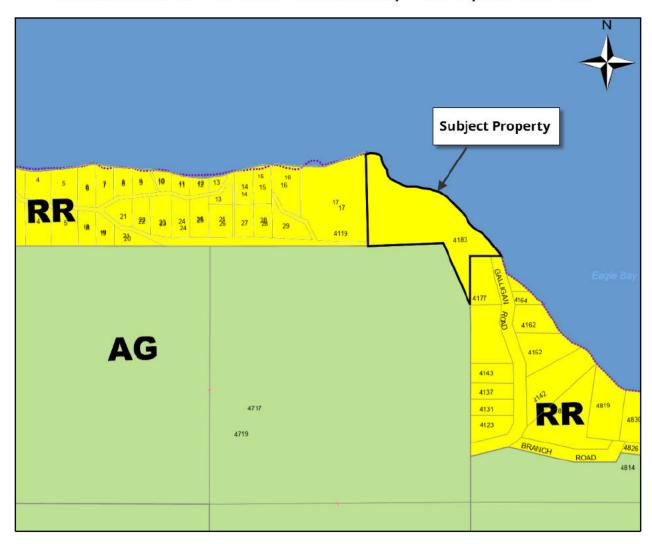
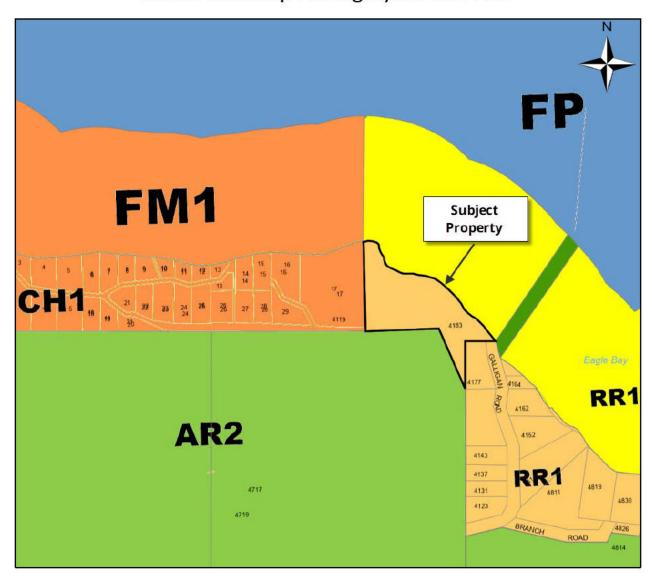
Location Map



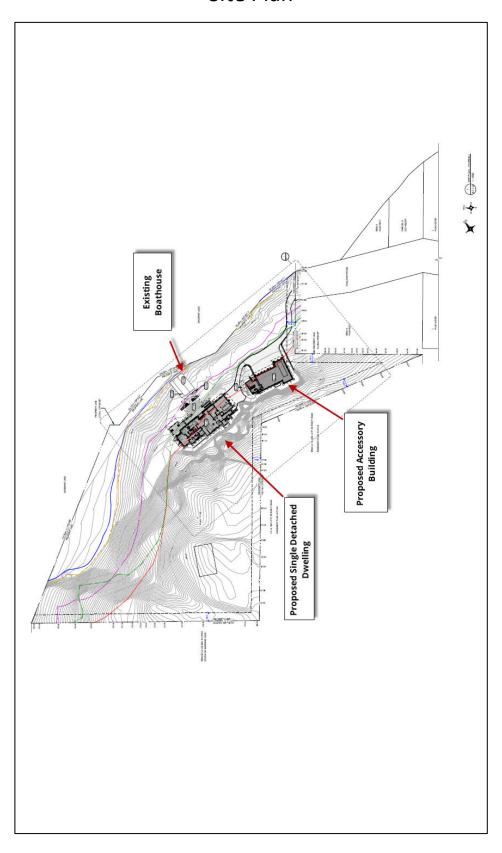
Electoral Area C Official Community Plan Bylaw No. 725



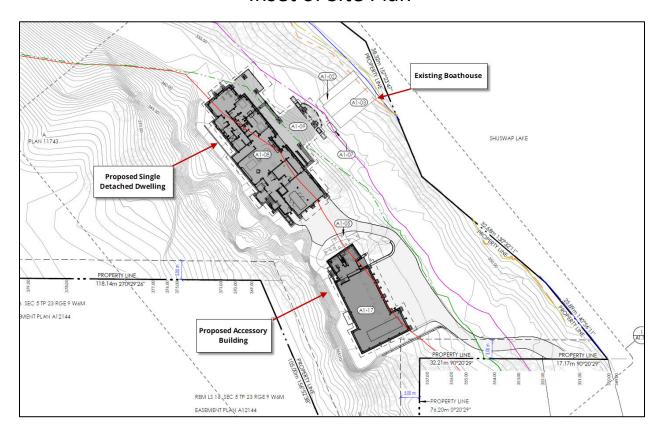
South Shuswap Zoning Bylaw No. 701



Site Plan

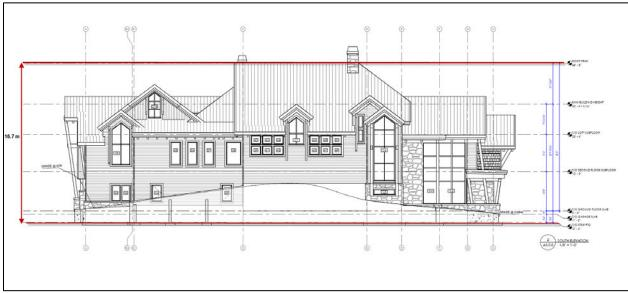


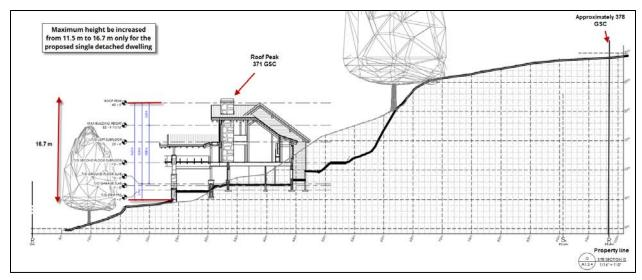
Inset of Site Plan



Elevation Plan for Single Detached Dwelling





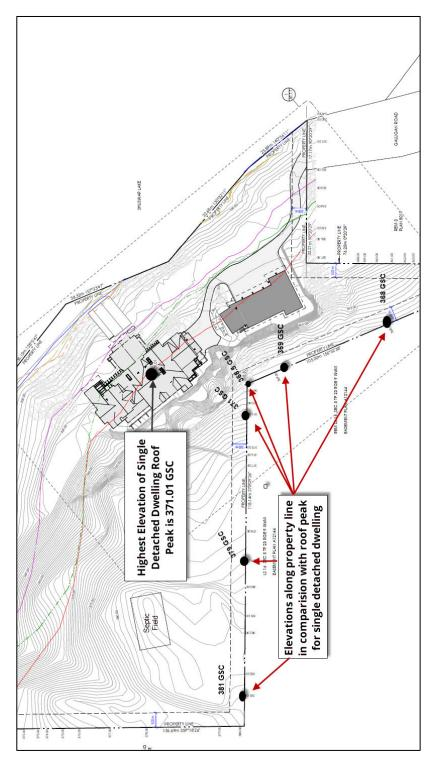




Conceptual Image for Single Detached Dwelling

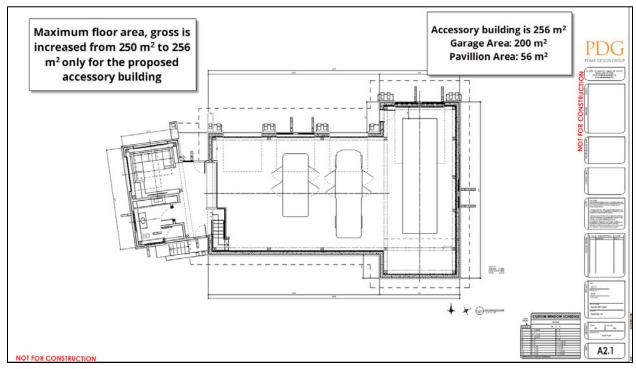


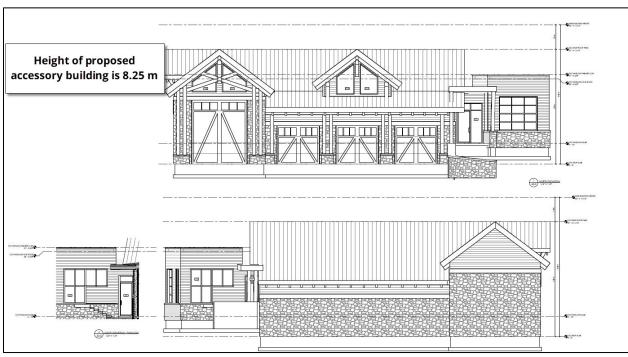
Elevations of Single Detached Dwelling



Elevations provided by applicant

Floor Plan/Elevation Plan for Accessory Building



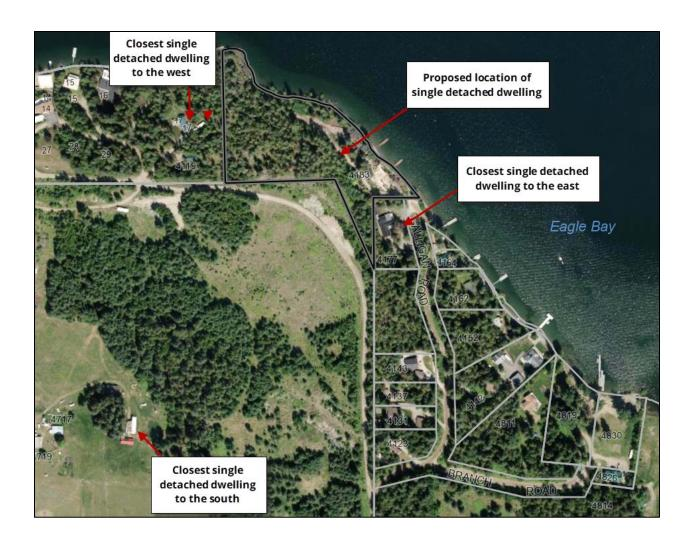


Conceptual Image for Accessory Building



2023 Ortho Imagery

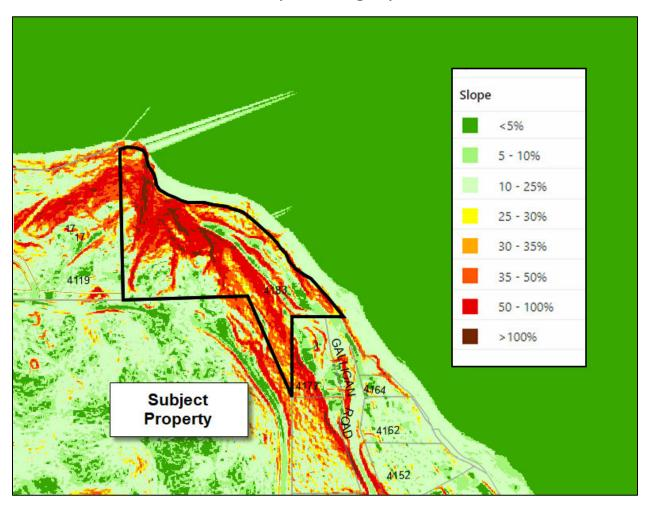




2023 Oblique Imagery



Slopes Imagery



Photos

Map showing approximate photo locations





Photos of proposed location of single detached dwelling facing northeast



Photo showing steep terrain where proposed single detached dwelling will be constructed facing northeast submitted by applicant.



Photos of proposed location of single detached dwelling southeast submitted by applicant



Proposed location of accessory building facing southwest submitted by applicant



Photo of Existing Boathouse with suite facing east submitted by agent