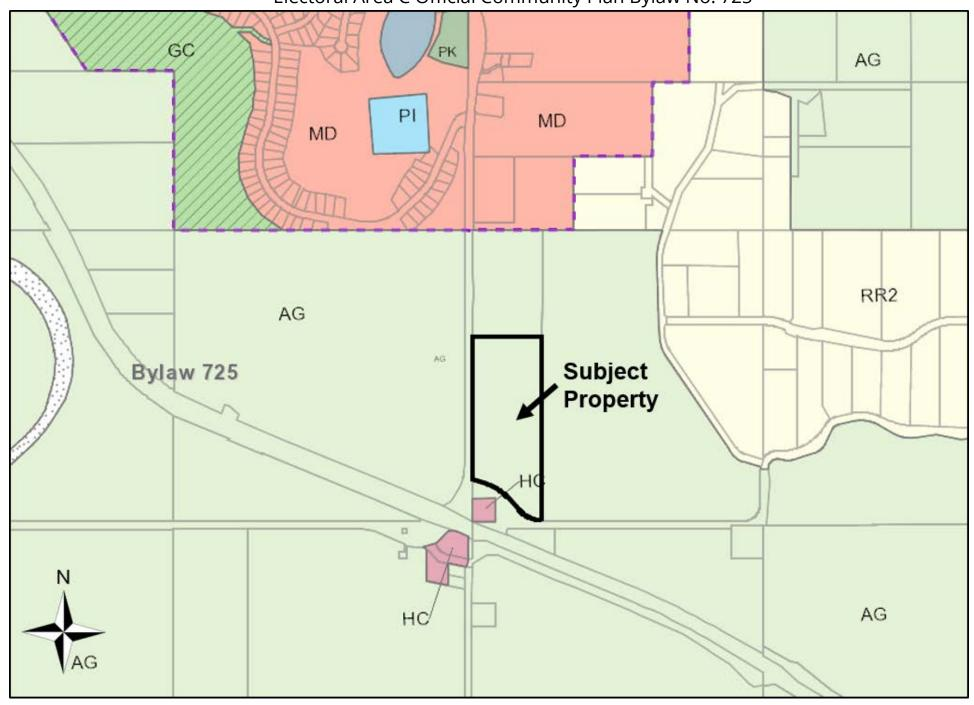
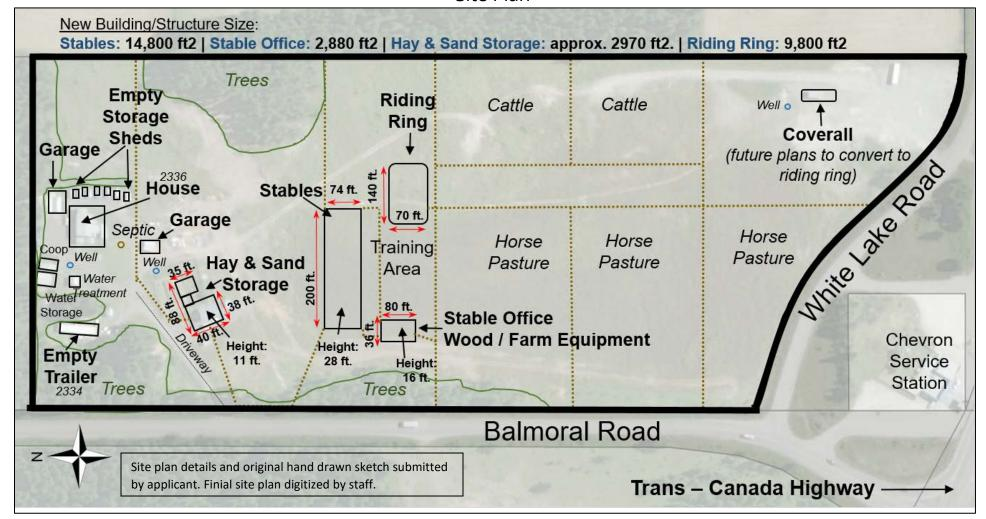
Location Shuswap Lake 2392 Subject White Lake Blind 2992 2970 2390 2954 Bay **Property** Trans-Canada Highway Fosberry Road Hendrickson Road 2995 2336 Tappen : **Balmoral Road** 2334 Shuswap Lake 4110 Salmon Arm Trans - Canada Highway No Highway Access 4210 3107 4216 White Lake Road 4269 White Lake Frontage Road 4157 White Creek Frontage Road 2782 → 3096 2235 2234 Ν 2796 2790 2210

Electoral Area C Official Community Plan Bylaw No. 725

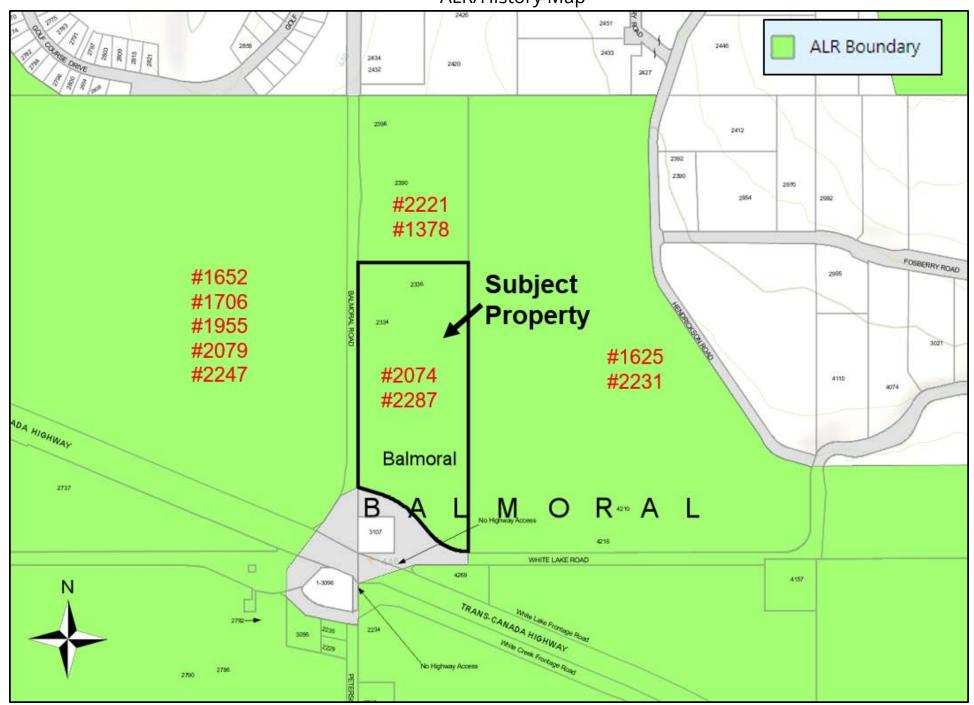


South Shuswap Zoning Bylaw No. 701 AR2 FOSBERRY ROAD AR1 Subject Property Bylaw 701 -South Shuswap Balmoral C4 C2 M O R A L WHITE LAKE ROAD N

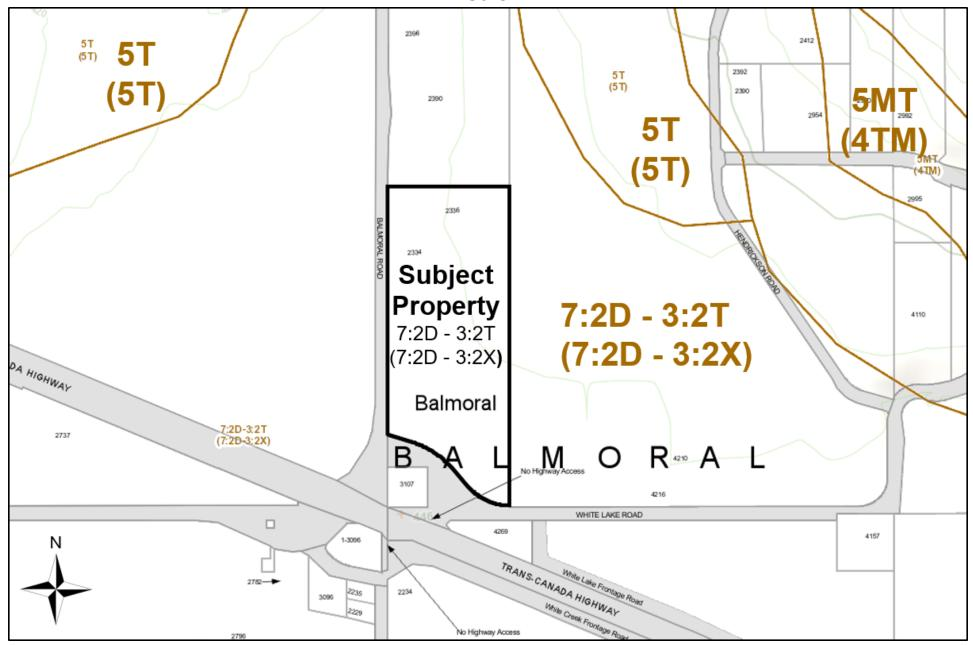
Site Plan



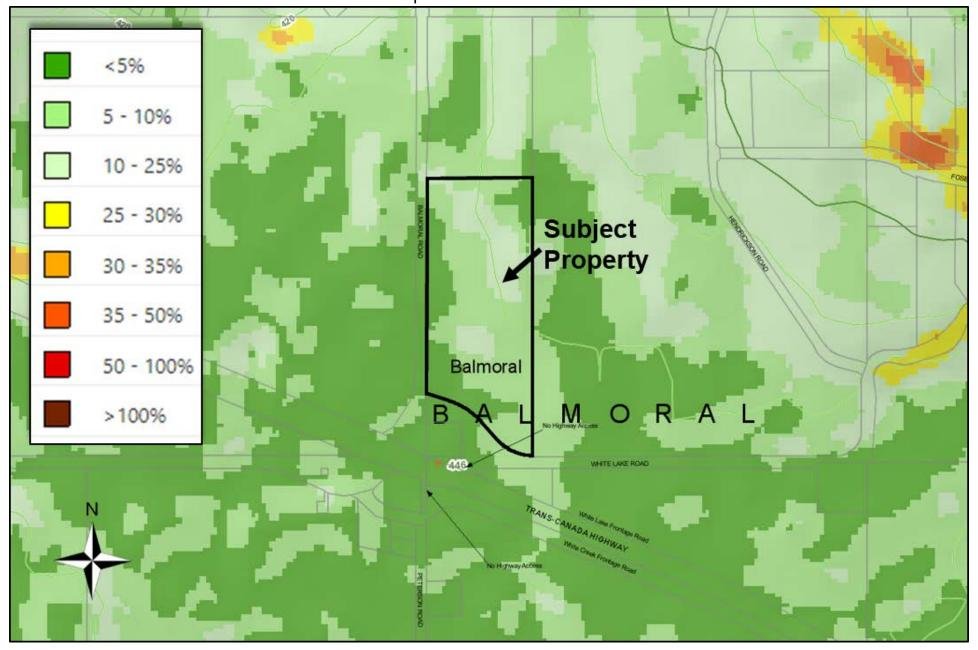
ALR/History Map



Soils



Slopes – 20 m Contours



Orthophoto



Photos

December 2018



Owner's Photo: the subject property and two buildings under construction.

December 2018





Staff Site Photos: Northern portion of the subject property showing the single family dwelling, trailer, and storage sheds.

December 2018 January 2019





Staff Site Photos: View from Balmoral Road looking east at the two newly constructed buildings. The building on the left is to be used as a stable and the building on the right is to be used for the stable office and wood / farm equipment.





Staff Site Photos: View from owner's driveway looking southeast at the proposed stable building.

December 2018





Staff Site Photos: photo on the left is looking south at the stable building under construction and some of the storage uses to be removed. Photo on right shows the coverall building and access to the property from White Lake Road.

April 2019





Owner's Photos: proposed stable building under construction.

May 8, 2019





The 3 shipping containers under construction without a building permit. Have since received a Stop Work Order.

June 2019





Owner's Photos: Stable with one horse being boarded.









Owner's Photos: Fenced pasture areas with one horse and four cattle. Top right image shows the riding ring and stable.