

## DEVELOPMENT VARIANCE PERMIT NO. 701-81

OWNER: Glenwood Beach Properties Ltd. 15<sup>th</sup> Floor, 1030 West Georgia Street Vancouver, BC

2. This permit applies only to the land described below:

The fractional northwest ¼ of Section 17, Township 23, Range 8, W6M KDYD Except Plan H16001 (PID: 013-857-177), which property is more particularly shown outlined in bold on the Location Map attached hereto as Schedule A.

3. The South Shuswap Zoning Bylaw No. 701, is hereby varied as follows:

Section 13.2.3 Minimum Setback From the rear parcel line from 5 m to 4.1 m for the existing single family dwelling and to 2.5 m for the existing deck attached to the dwelling, for Share Lot #3 only,

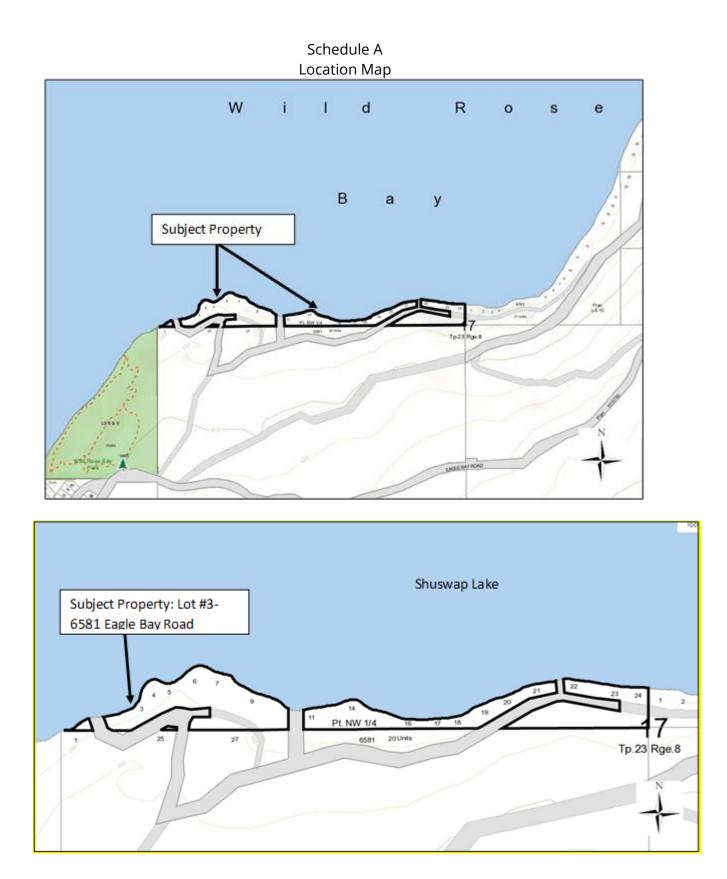
as more particularly shown on the Site Plans attached hereto as Schedule B and Building Drawings and Photos attached hereto as Schedule C.

4. This permit is NOT a building permit.

AUTHORIZED AND ISSUED BY RESOLUTION of the Columbia Shuswap Regional District Board on the \_\_\_\_\_ day of \_\_\_\_\_, 2018.

CORPORATE OFFICER

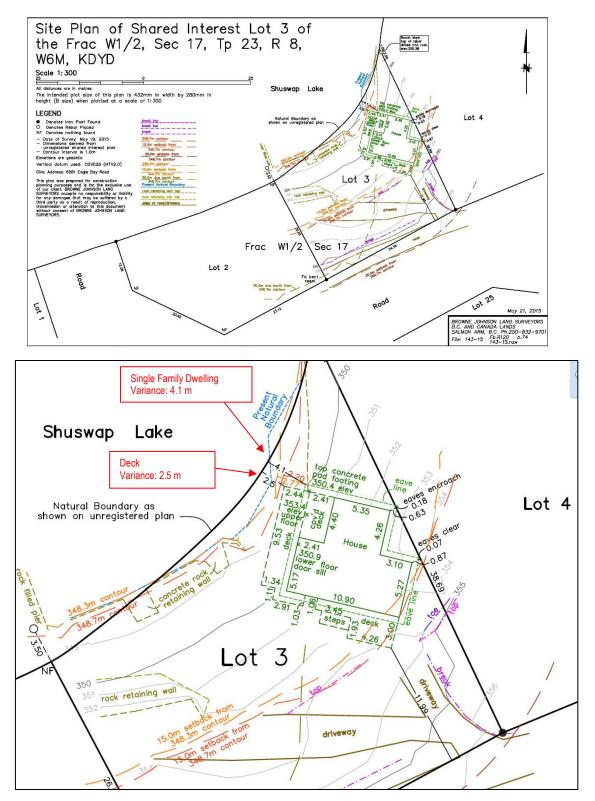
NOTE: Subject to Section 504 of the Local Government Act, if the development of the subject property is not substantially commenced within two years after the issuance of this permit, the permit automatically lapses.



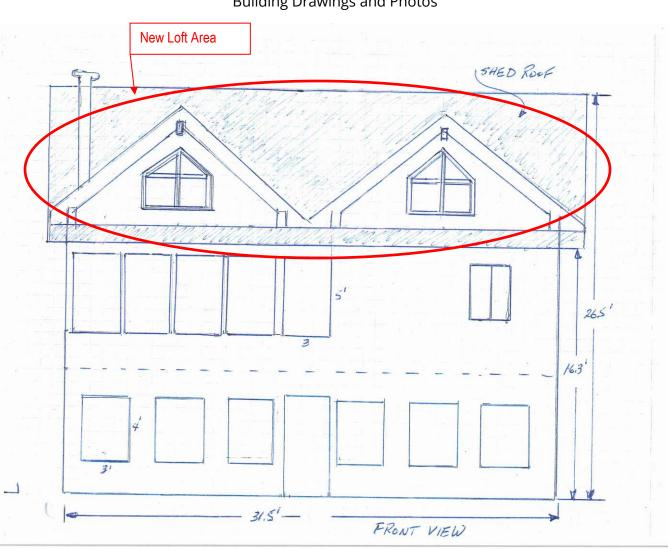
COLUMBIA SHUSWAP REGIONAL DISTRICT

Page 2 of 6

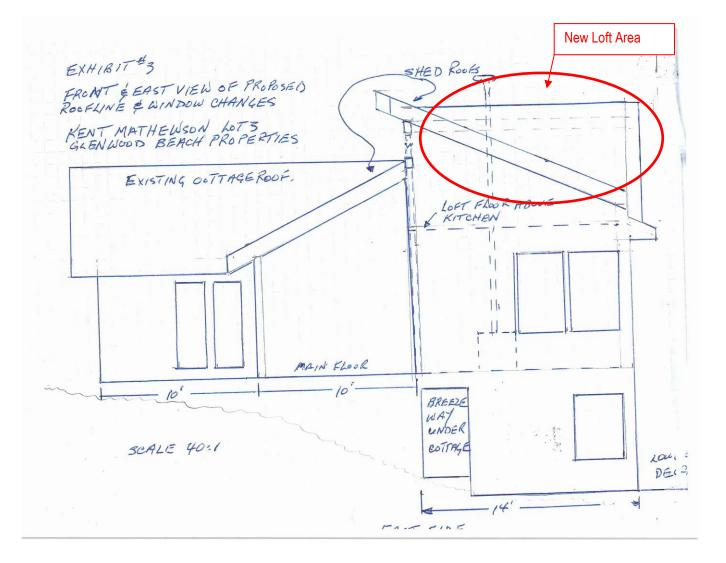




COLUMBIA SHUSWAP REGIONAL DISTRICT



Schedule C Building Drawings and Photos



FORM 1

Riparian Areas Regulation - Qualified Environmental Professional - Assessment Report

## Section 6. Photos

Provide a description of what the photo is depicting, and where it is in relation to the site plan.



Photo 1. The existing house is completely within the 15-30 m SPEA on this Shuswap Lake shoreline lot.



**Photo 2.** The existing house was constructed in 1963 with little disturbance to the natural boulder/bedrock shoreline and surrounding trees.

Form 1

Page 12 of 15

**COLUMBIA SHUSWAP REGIONAL DISTRICT**