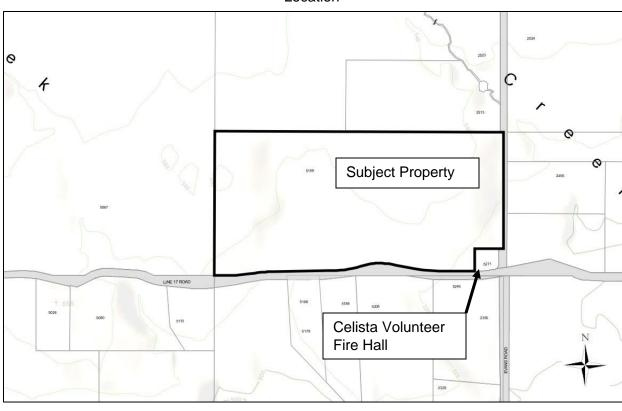
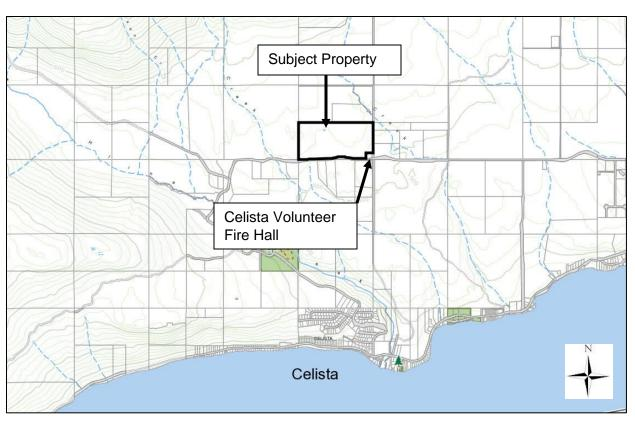
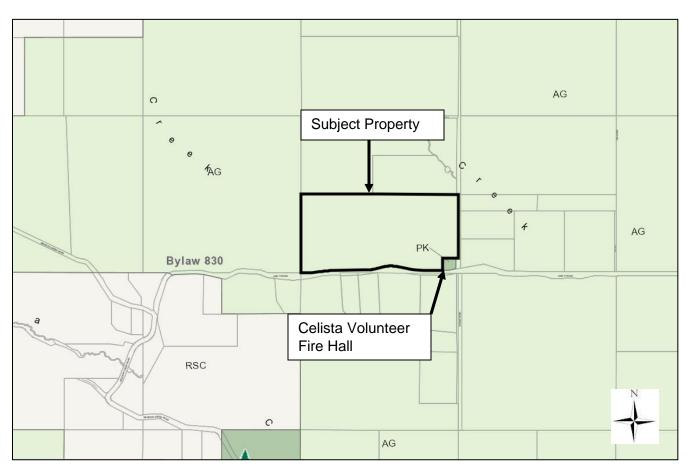
### Location

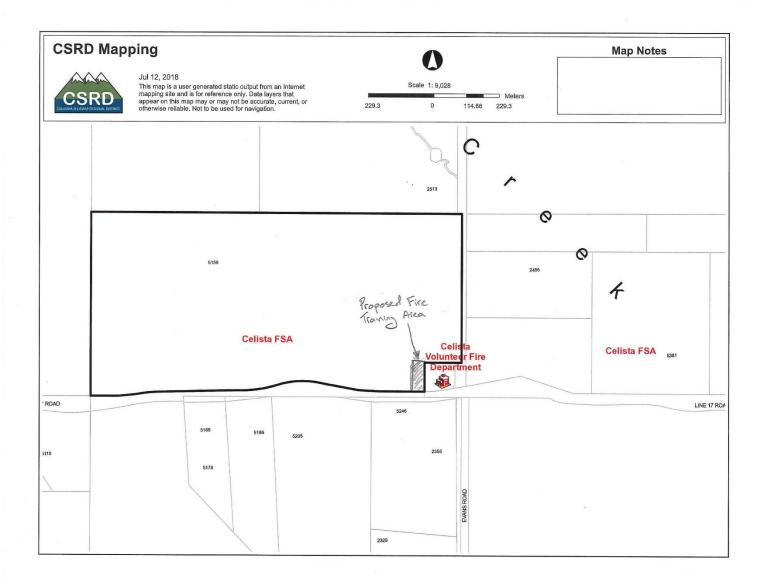




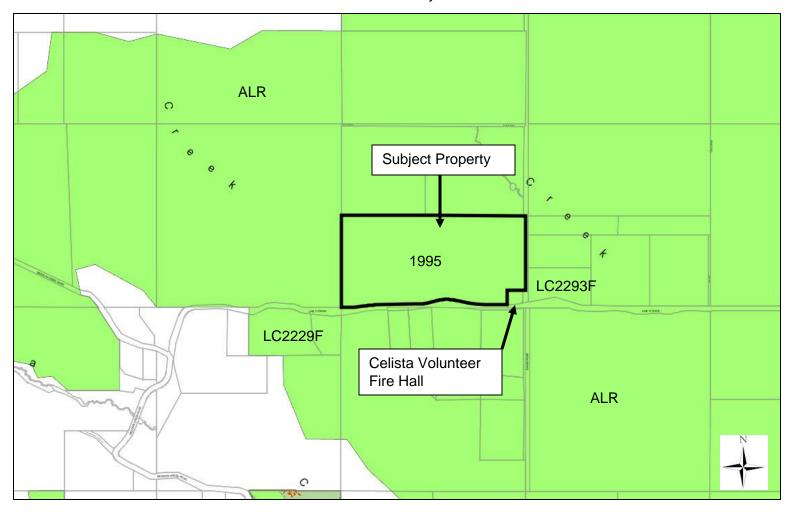
# OCP

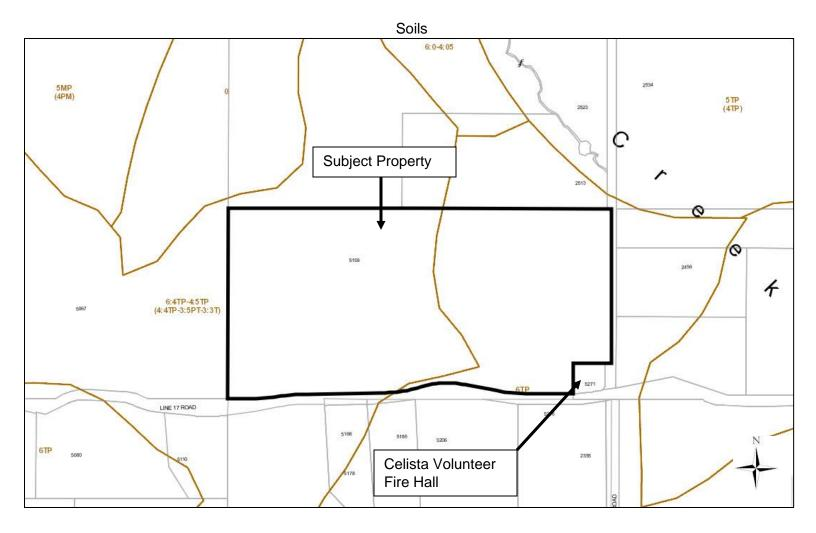


#### Site Plan

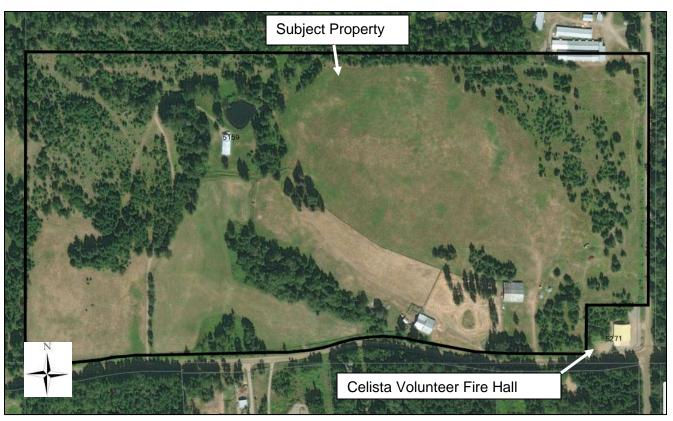


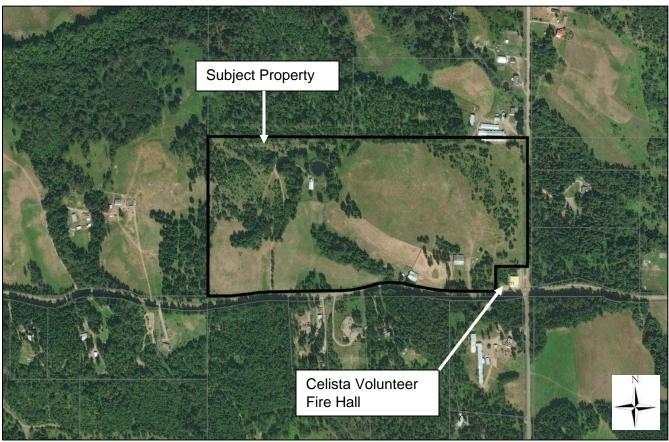
# ALR/History





# Orthophotographs





### **Photos**



View of Celista Volunteer Fire Hall



View of proposed training area with the fire hall to the right



View of the back of the fire hall



View of fire hall and proposed training area to the rear, Line 17 road to the left